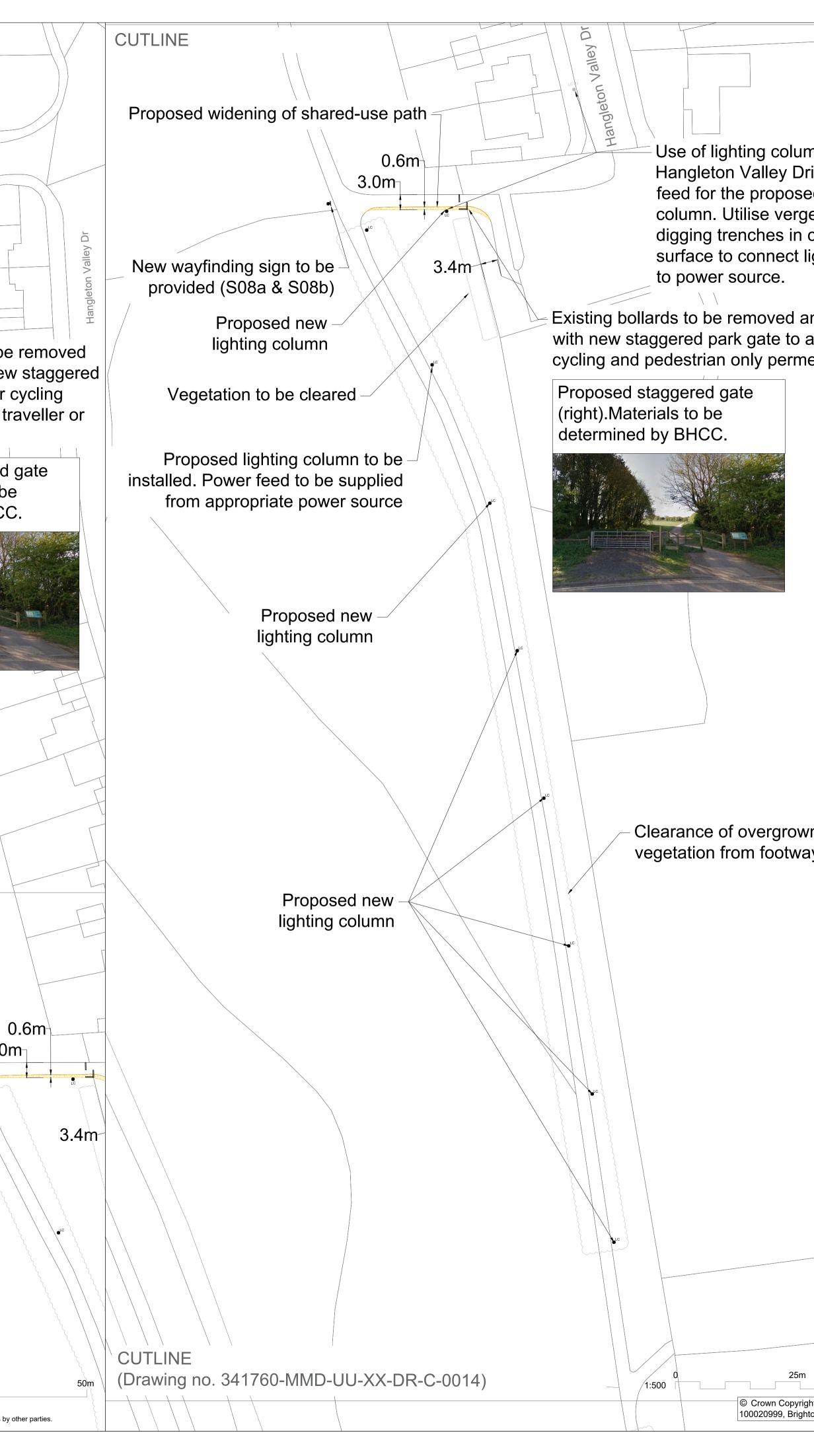
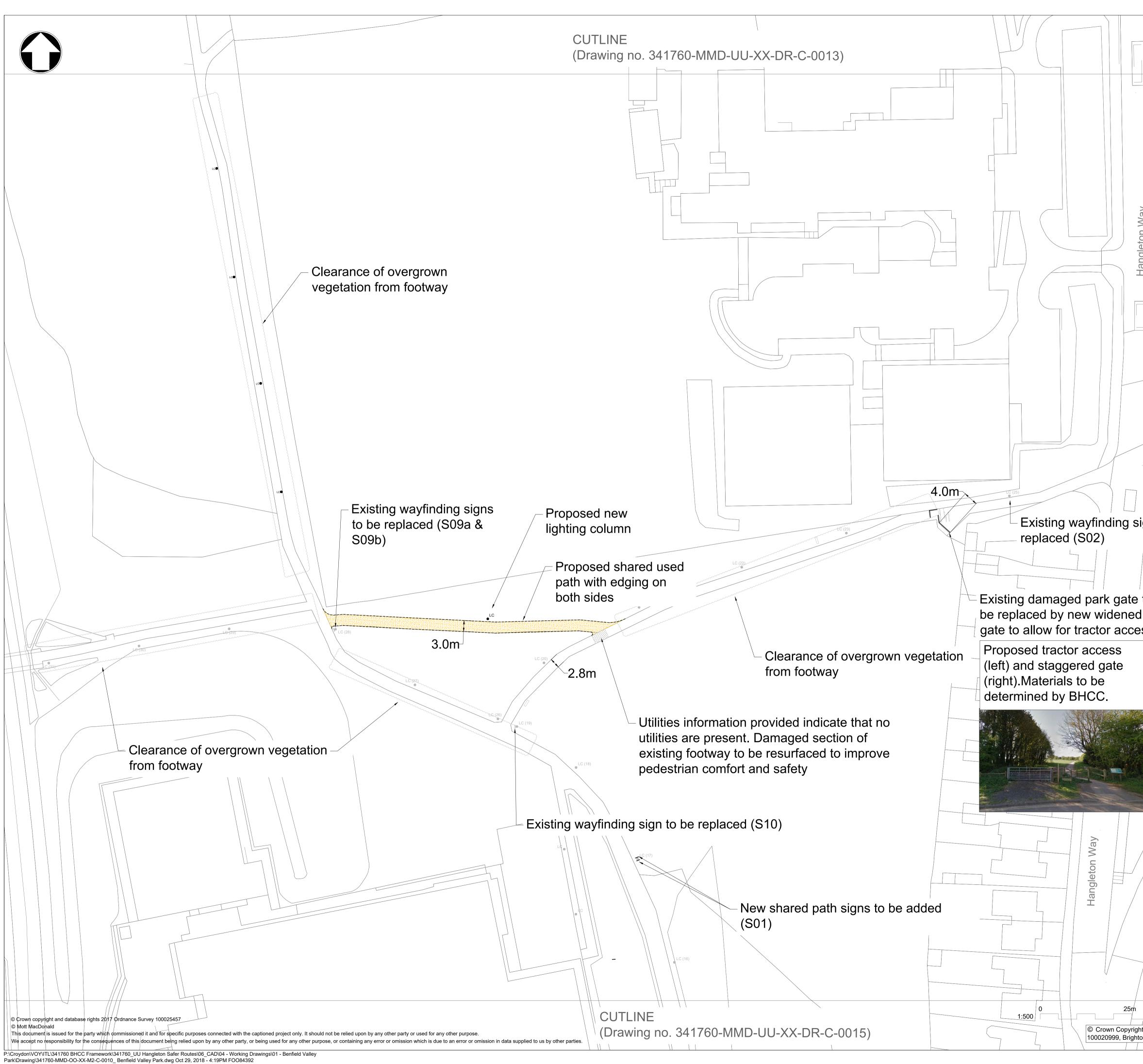
Existing bollards to be removed and replaced with new staggered park gate to allow for cycling permeability without traveller or motorbike access Proposed staggered gate (right).Materials to be New wayfinding sign to be provided (S02) determined by BHCC. 193 Existing park wayfinding map to be replaced CUTLINE (Drawing no. 341760-MMD-UU-XX-DR-C-0013) 3.0m∖ © Crown copyright and database rights/2017/Ordnance Survey 100025457 1:500 © Mott MacDonald This document is issued for the party which commissioned it and for specific purposes connected with the captioned project only. It should not be relied upon by any other party or used for any other purpose. We accept no responsibility for the consequences of this document being relied upon by any other party, or being used for any other purpose, or containing any error or omission which is due to an error or omission in data supplied to us by other parties. P:\Croydon\VOY\ITL\341760 BHCC Framework\341760_UU Hangleton Safer Routes\06_CAD\04 - Working Drawings\01 - Benfield Valley

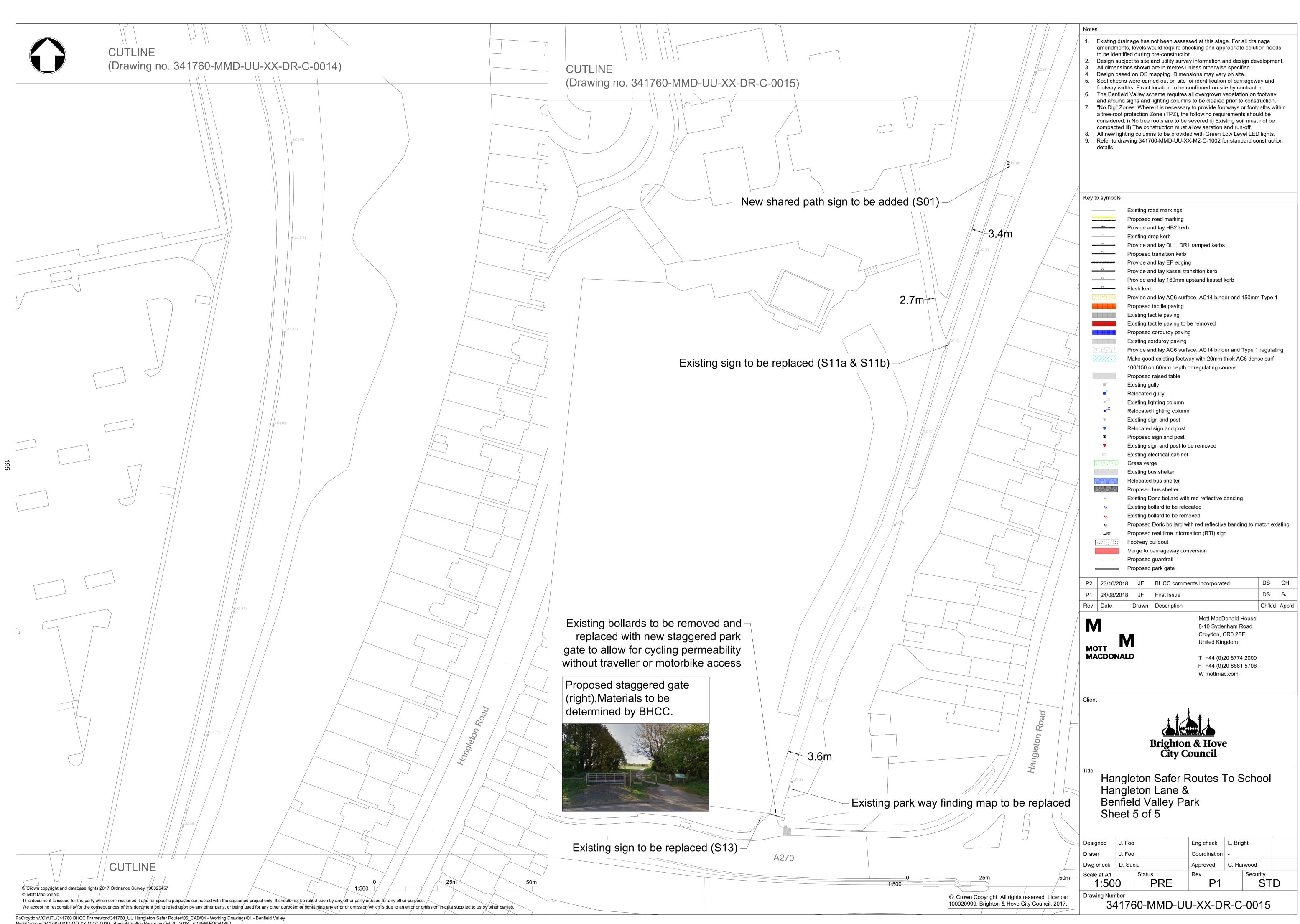


	Notos	`										
mn (1) on prive as a power ed lighting ge to avoid car park lighting column	 Notes Existing drainage has not been assessed at this stage. For all drainage amendments, levels would require checking and appropriate solution needs to be identified during pre-construction. Design subject to site and utility survey information and design development. All dimensions shown are in metres unless otherwise specified Design based on OS mapping. Dimensions may vary on site. Spot checks were carried out on site for identification of carriageway and footway widths. Exact location to be confirmed on site by contractor. The Benfield Valley scheme requires all overgrown vegetation on footway and around signs and lighting columns to be cleared prior to construction. "No Dig" Zones: Where it is necessary to provide footways or footpaths within a tree-root protection Zone (TPZ), the following requirements should be considered: i) No tree roots are to be severed ii) Existing soil must not be compacted iii) The construction must allow aeration and run-off. All new lighting columns to be provided with Green Low Level LED lights. Refer drawing 341760-MMD-UU-XX-M2-C-1002 for standard construction details. 											
	Key to symbols											
and replaced		-	Evisting ro	ad markings								
-	and the second		•	road marking								
allow for	_		Provide ar)								
neability			Existing dı Provide ar	•	1 ramped kerbs							
	_	ТК	Proposed	transition kerb								
				nd lay EF edgin nd lay kassel tra	-							
				•	upstand kassel kerb							
	200		Flush kerb			.						
	<u>838</u>			tactile paving	ace, AC14 binder and 150r	nm Type 1						
	Existing tactile paving											
			be removed g									
			9									
				•	ace, AC14 binder and Type	•	ng					
			-	-	vay with 20mm thick AC6 do or regulating course	ense sun						
			Proposed raised table									
			Existing gully Relocated gully									
		10	Existing lighting column									
			Relocated lighting column Existing sign and post									
			-	Relocated sign and post								
				sign and post	he removed							
		 Existing sign and post to be removed Existing electrical cabinet 										
			Grass ver	-								
		Existing bus shelter Relocated bus shelter										
	 Proposed bus shelter Existing Doric bollard with red reflective banding 											
			•	ollard to be relo								
		-	•		ith red reflective banding to	match exi	isting					
vn	Ē		Proposed Footway b		nation (RTI) sign							
ау	Verge to carriageway conversion											
	8		Proposed Proposed	-								
	D 0	23/10/2018	JF		anto incornorated	DS	СН					
	P2 P1	23/10/2018		First Issue	ents incorporated	DS	SJ					
	Rev	Date	Drawn	Description			App'd					
		_			Mott MacDonald Hous							
	Mott MacDonald House8-10 Sydenham Road											
	Croydon, CR0 2EE United Kingdom											
	MC MA				T + 44 (0)20 8774 20(20						
	1717				T +44 (0)20 8774 200 F +44 (0)20 8681 570							
	W mottmac.com											
	Client											
					i i							
	Brighton & Hove City Council											
	Title			-								
	Hangleton Safer Routes To School											
	Hangleton Lane &											
				alley Pa	ark							
	Sheet 3 of 5											
	Desig	jned J. F	00		Eng check L. Bright							
	Draw	n J. F	00		Coordination -							
	-		Suciu		Approved C. Harwoo							
n 50m		at A1	Status	PRE	Rev Se	curity STE)					
abt All rights recorded Licenses		ing Number					/					
ght. All rights reserved. Licence: hton & Hove City Council. 2017.	aWום	-	760-N	1MD-UI	J-XX-DR-C-0	013						
			11									

Park\Drawing\341760-MMD-OO-XX-M2-C-0010_ Benfield Valley Park.dwg Oct 29, 2018 - 4:18PM FOO84392



]			
	 Notes Existing drainage has not been assessed at this stage. For all drainage amendments, levels would require checking and appropriate solution needs to be identified during pre-construction. Design subject to site and utility survey information and design development. All dimensions shown are in metres unless otherwise specified Design based on OS mapping. Dimensions may vary on site. Spot checks were carried out on site for identification of carriageway and footway widths. Exact location to be confirmed on site by contractor. The Benfield Valley scheme requires all overgrown vegetation on footway and around signs and lighting columns to be cleared prior to construction. "No Dig" Zones: Where it is necessary to provide footways or footpaths within a tree-root protection Zone (TPZ), the following requirements should be considered: i) No tree roots are to be severed ii) Existing soil must not be compacted iii) The construction must allow aeration and run-off. All new lighting columns to be provided with Green Low Level LED lights. Refer drawing 341760-MMD-UU-XX-M2-C-1002 for standard construction details. 									
ay	12									
Tangleton Way	Key to	o symbols								
	ataratara Manana		•	ad markings						
00	Proposed road marking Provide and lay HB2 kerb									
	Existing drop kerb Provide and lay DL1, DR1 ramped kerbs									
- /	_			transition kerb	י זמוווףכע גפוטא					
			Provide ar	nd lay EF edging	•					
	_			nd lay kassel tra nd lay 160mm u	nsition kerb pstand kassel kerb					
		FK	Flush kerb)						
				nd lay AC6 surfa tactile paving	ace, AC14 binder and 150mm	ו Type 1				
				ctile paving						
			•	ctile paving to b						
				corduroy paving orduroy paving	9					
				-	ace, AC14 binder and Type 1	-	ing			
			-	-	ay with 20mm thick AC6 den or regulating course	se surf				
			•	raised table						
		G	Existing gu Relocated	-						
		•LC	Existing lig	phting column						
				lighting columr gn and post	1					
			-	sign and post						
				sign and post gn and post to l	be removed					
ian to ho			-	ectrical cabinet						
ign to be			Grass vere Existing bu	-						
			-	bus shelter						
				bus shelter oric bollard with	n red reflective banding					
			-	ollard to be relo	-					
· · · · · · · · · · · · · · · · · · ·			-	ollard to be rem	oved ith red reflective banding to m	natch ex	isting			
to		_	•		nation (RTI) sign		isting			
1			Footway b	uildout arriageway con	worsion					
SS			Proposed							
			Proposed	park gate						
	P2	23/10/2018	3 JF	BHCC comme	ents incorporated	DS	СН			
	P1	24/08/2018		First Issue		DS	SJ			
	Rev	Date	Drawn	Description		Ch'k'd	App'd			
	N				Mott MacDonald House 8-10 Sydenham Road					
	IV	_	Л		Croydon, CR0 2EE					
	МО				United Kingdom					
	MA	CDONAL	D		T +44 (0)20 8774 2000 F +44 (0)20 8681 5706					
					F +44 (0)20 8681 5706 W mottmac.com					
<i>Δε</i> ζ	Client	:								
Hangleton Road										
eto,				大乙						
10 Line Line Line Line Line Line Line Line			-							
/ ¥ /			J	City C	n & Hove ouncil					
					~ ~ ~ ~ ~ ~ ~ ~ ~ ~ ~ ~ ~ ~ ~ ~ ~ ~ ~ ~					
/ /// `	Title	Hand	leton	Safer F	Routes To Sch	ool				
				Lane &		1				
		-		alley Pa						
		Shee		•						
		_	m							
1 /	Desig	ned J. F	00		Eng check L. Bright					
	Desig				Coordination -					
			Suciu		Approved C. Harwood					
50m	Scale	at A1	Status		Rev Secu					
		1:500		PRE	P1	STE	ע			
nt. All rights reserved. Licence: on & Hove City Council. 2017.	Drawi	ing Number 341 7	760_1	יי ו_חאא	J-XX-DR-C-00	1/				
		341	100-IV		J-77-DK-0-00	I 4				



Park\Drawing\341760-MMD-OO-XX-M2-C-0010_Benfield Valley Park.dwg Oct 29, 2018 - 4:19PM FOO84392